#### **HyDrone RCV -** Remote Controlled Vessel



Ted Read – Ohmex Ltd.

#### **RCVs – Early Days**

- The Grove (NPL)
- NMI 1985
- Hydrocat I & II
- Solent trials
- BMT Ceemaid









#### **RCV surveys – Why ?**

- Remote deployment
- Transportability
- Health & Safety
- Personnel costs
- Environmental concerns







### **HyDrone - Background**



- Small river surveys
- Difficult launch sites
- Overhanging canopy
- Weed & debris
- Bridges & Structures
- Right of Access



# **RCV's – Negatives ?**

- Too big and heavy X
- Too Fast X
- Unstable monohull X
- Expensive X
- Non Modular X







### Hydrone – Positives ?

1997

2014

Stable multihull

- KISS technology
- Lightweight
- Low cost
- Flexible design
- Towable √

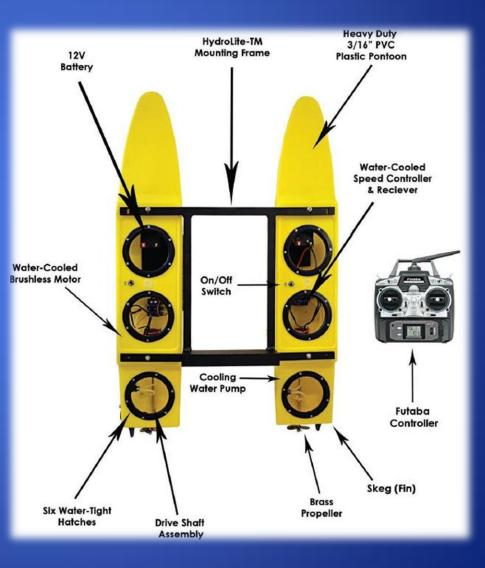


2010

2005

### HyDrone - Basic Design Concept ...

- Modular frame
- Independent Hulls
- ISM Radio Controlled
- Twin propellers
- Counter-rotation
- Flexible power
- Brushless motors
- Water cooled
- Easy access



## HyDrone Hydrographic use

- HydroLite platform
- SonarMite E/S
- RTK GPS
- Robotic Total Station
- Local/Remote data
- Long work cycle
- Easy battery swap





# HyDrone SonarMite Echo Sounder

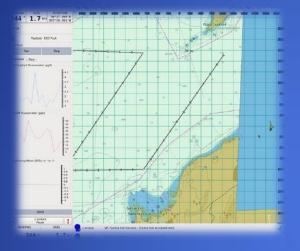


- Bluetooth + Serial
- Low power DSP Process
- Rechargeable batteries
- < 6Kg total weight</p>
- Integrated QA function
- 8 Hour operation
- 0.3 to 75m depths @ 2Hz
- 235 KHz frequency





#### **HyDrone - Autonomous Operation**



- Unseen obstacles X
- Floating Debris X
- Planning required X
- High skill overhead X
- Semi Autonomous






#### HyDrone Stable platform

- <20Kg Payload</p>
- SonarMite DFX
- ADCP flow meter
- O2 Water Quality
- Geophysics







# HyDrone – Software

- Xylem Hypack
- QPS Qinsy
- Ohmex Tablet/PDA
- Trimble Access, Hydropro
- Sitech SCS900
- Leica Viva, Captivate
- Topcon Magnet, Topsurv
- Carlson SurvCE









**hydrographic** and marine software solutions



# ΤΟΡΟΟΛ







#### 57<sup>th</sup> Marine Measurement Forum – March 2016 HyDrone – Android BYOD

۰ م		*	⊿ 🖻 3:	30
<del>洌</del> SonarMite+ App				
🗸 Bluetooth	GPS	s 🖂	Loggin	g
TM130114 ->00:01:95:1C:13:26				
Connect	Disconnect			
-0.27 m -0.28 m -0.28 m -0.27 m -0.27 m -0.27 m				
Depth 0.27 m (9)		La:50	22221 222	
Format+	Reset	V	ersion	
SV- SV+	KML	GPS	Log	



#### Further Information - Q&A ?





- www.seafloorsystems.com
- www.ohmex.com